


pennsylvania environmental council

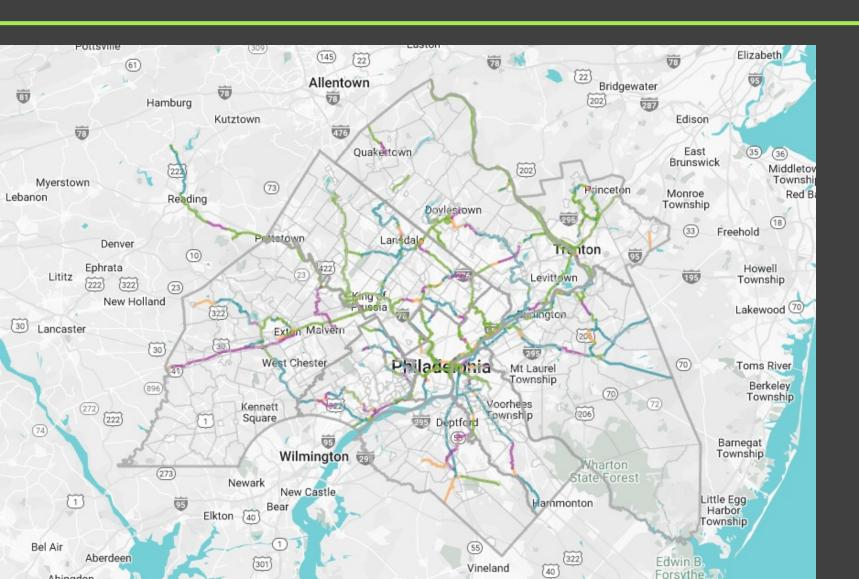


THE CIRCUIT TRAILS



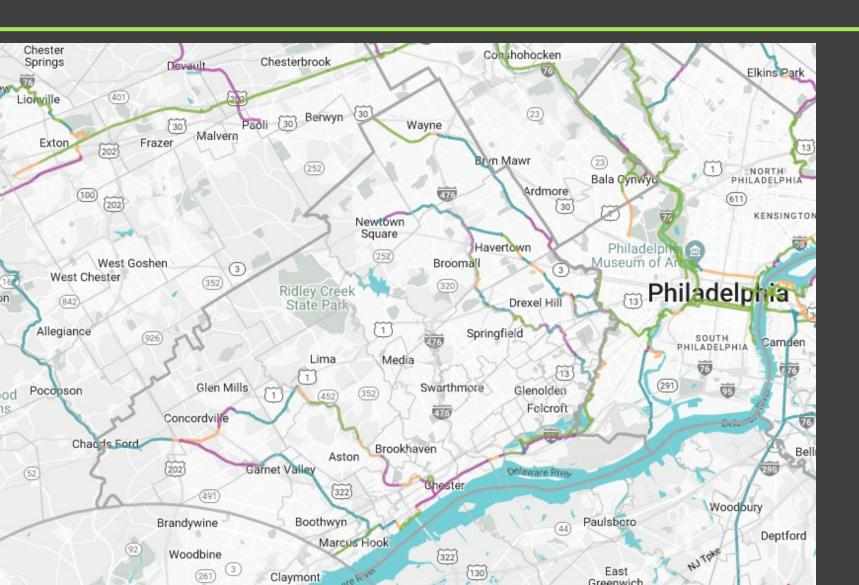


The Circuit Trails



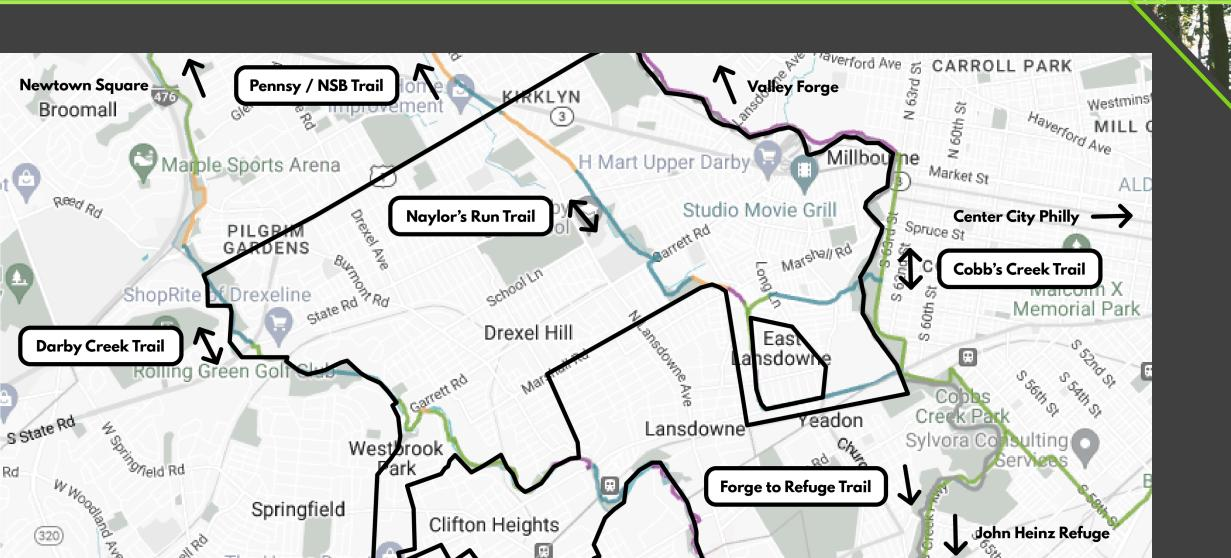
The Circuit Trails is the Philadelphia region's 800+ mile network of interconnected, multiuse trails.

The Circuit Trails - DelCo




- Forge to Refuge Trail
- Newtown Square Branch / Naylor's Run / Pennsy Trail
- Darby Creek Trail
- East Coast Greenway
- Chester Creek Trail
- Garnet Valley Greenway
- Octoraro Trail

The Circuit Trails - UDT



Recent Success & Ongoing Work







Darby Creek Trail: Gillespie Park + Bridge

- Completed: Spring 2023
- **Length:** ~1/3 mile
- Connections: existing
 DCT past Swedish
 Cabin, Drexeline Station
 & Shopping Center





Naylor's Run Trail: Sections 7-8

- **Completed:** Summer 2023
- Length: ~3/4 mile
- Connections:

 Cardington Branch,
 Cobbs Creek Trail,
 Philadelphia





Darby Creek Trail: Drexeline Shopping Center

- Completed: Fall 2023
- Length: ~1/3 mile
- Connections: Pilgrim Park, Drexeline Station & Shopping Center





Naylor's Run Trail: Section 6

 50% funded through DCNR C2P2, applying for match through DVRPC RTP Spring 2024




Naylor's Run Trail: Entire Corridor

- Reconnecting Communities Grant (awaiting response)
 - Community engagement
 - PECO Agreement
 - Preliminary engineering



Naylor's Run Trail & Park Lawn to Meadow Conversions

 DCNR-funded installation of native plants and green stormwater infrastructure along NRT & in Naylor's Run Park



Darby Creek Trail: Second Bridge in Gillespie Park

 \$500,000 recently acquired through DelCo Greenways




Upper Darby invited to join Vision Zero effort

 Potential projects may include: new pavement markings, pedestrian islands, traffic calming, bike lanes, etc.



pennsylvania environmental council



THE CIRCUIT TRAILS



